DURHAM · CHAPEL HILL · CARRBORO -



PLANNING TOMORROW'S TRANSPORTATION

MPO 101: Member Orientation for the DCHC MPO

Kelly Richard, Transportation Planner April 16, 2024

Virtual Meeting Housekeeping

- Type your name, title, and jurisdiction in the chat
- Post questions in the chat at any time; we will have several opportunities for questions throughout the presentation
- Meeting will be recorded for future viewing



Overview of Today's Training



Learning Objectives

- Introduction to Metropolitan Planning Organizations (MPOs)
- Introduction to the DCHC MPO
- Learn about our governing documents
- Understand our major work activities
- Understand your role





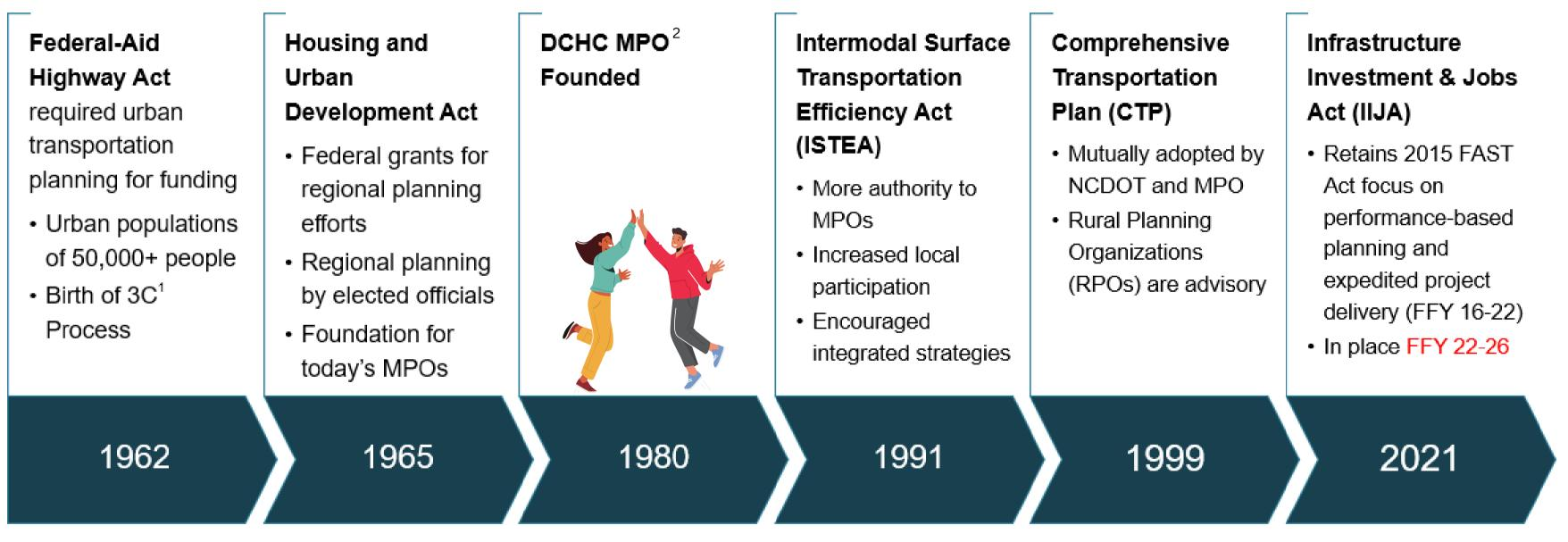
What is a Metropolitan Planning Organization (MPO)?





MPO History & Purpose

Metropolitan Planning Organizations (MPOs) are responsible for transportation planning and programming for a designated, urbanized region.



- ¹ Continuing, Cooperative, and Comprehensive
- ² The Capital Area MPO was founded in 1964 and the Burlington-Graham MPO was founded in 1973. The DCHC MPO name has not changed since its founding but we are actively undergoing a rebrand for public relevancy.



https://ampo.org/about-us/about-mpos/

3C Planning Process

Continuing

Population growth, land use

Cooperative

Regional communication

<u>Comprehensive</u>

Safety, connectivity, access

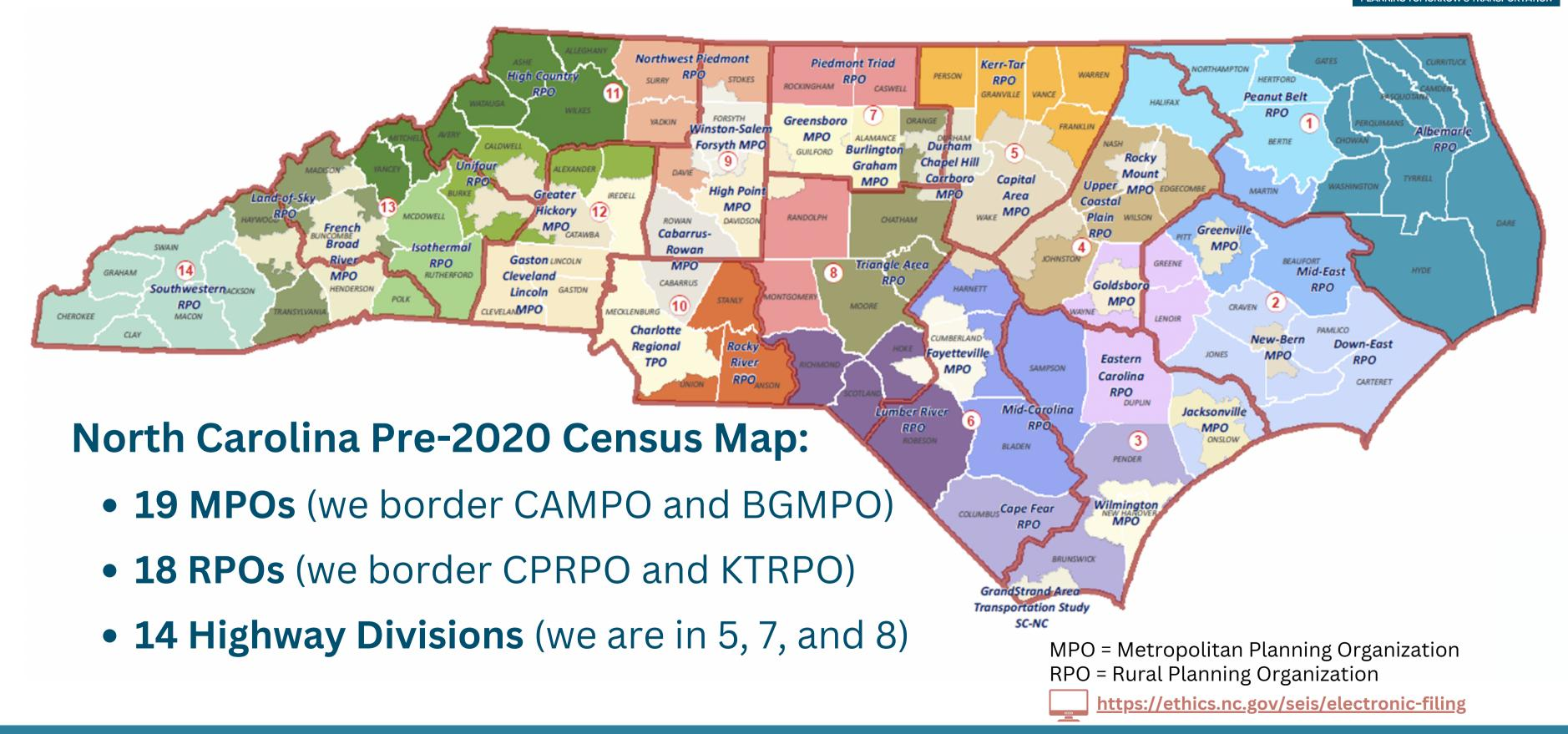




https://safety.fhwa.dot.gov/tsp/fhwasa16116/mod2.cfm

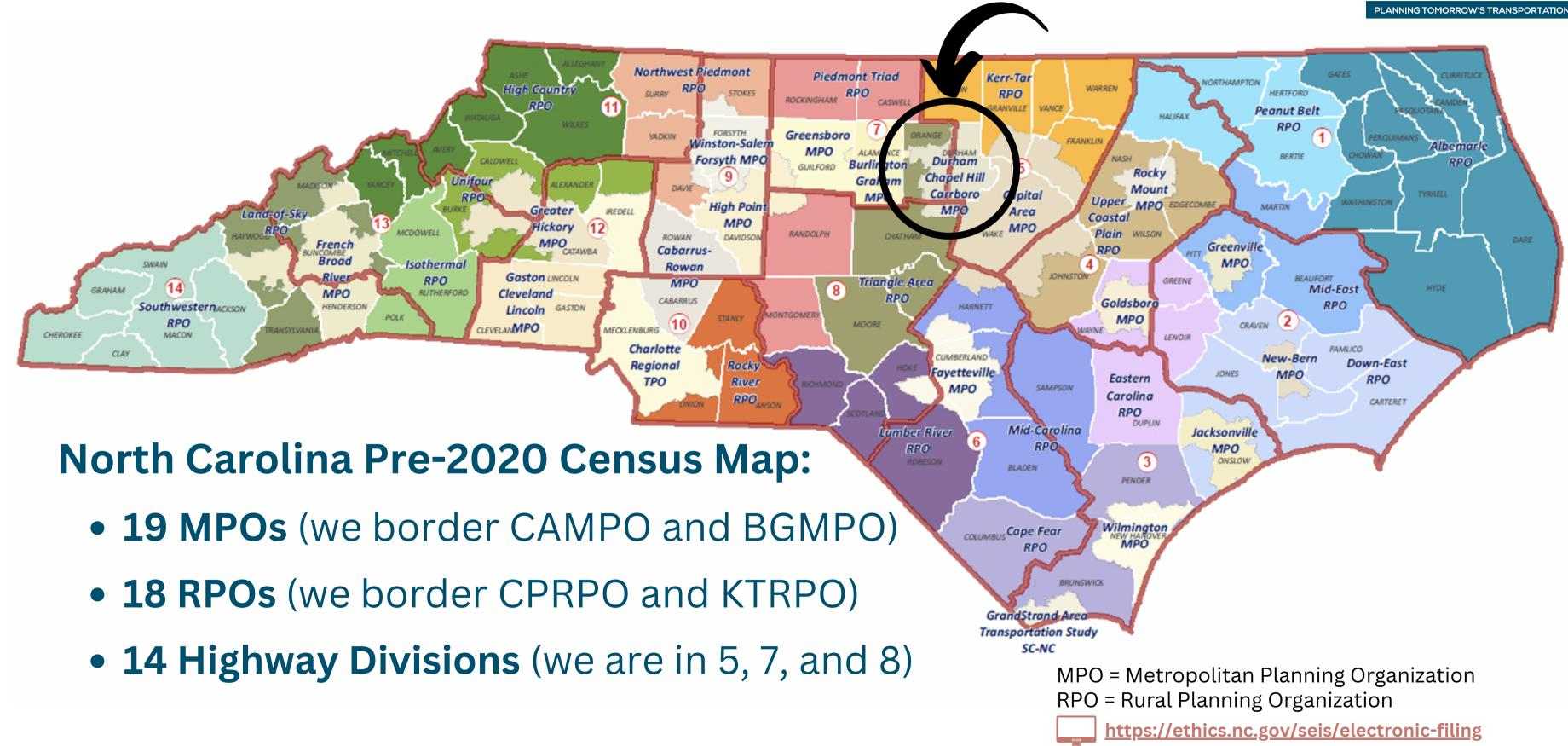
DURHAM · CHAPEL HILL · CARRBORC

North Carolina MPOs, RPOs, and NCDOT Highway Divisions



DURHAM · CHAPEL HILL · CARRBORO – DICHARCON METROPOLITAN PLANNING ORGANIZATION – PLANNING TOMORROW'S TRANSPORTATION

North Carolina MPOs, RPOs, and NCDOT Highway Divisions



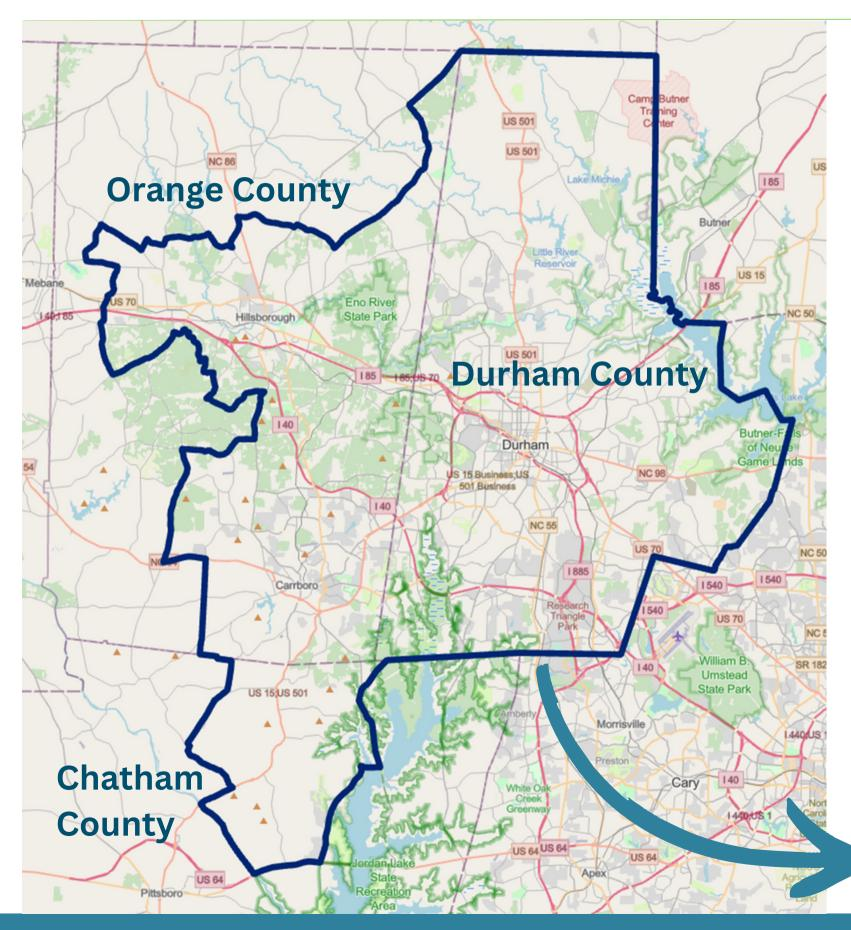
DURHAM · CHAPEL HILL · CARRBORO -

What Should You Know About DCHC MPO and What Is Your Role?





DCHC MPO Boundaries (Post-2020 Census) & Composition



MPO Composition

Member Jurisdictions & Agencies: Towns, Cities, Counties, Universities, State, Federal, Transit Agencies, etc.

MPO Board

- - Staff members from member jurisdictions and

• MPO Staff

Current urban area + 20 years

DCHCMPO.ORG



• Voting: Local Elected Officials, NCDOT BOT,

GoTriangle; Non-voting: FHA

MPO Technical Committee

agencies (voting and non-voting members)

Lead Planning Agency (LPA)



DCHC MPO Members



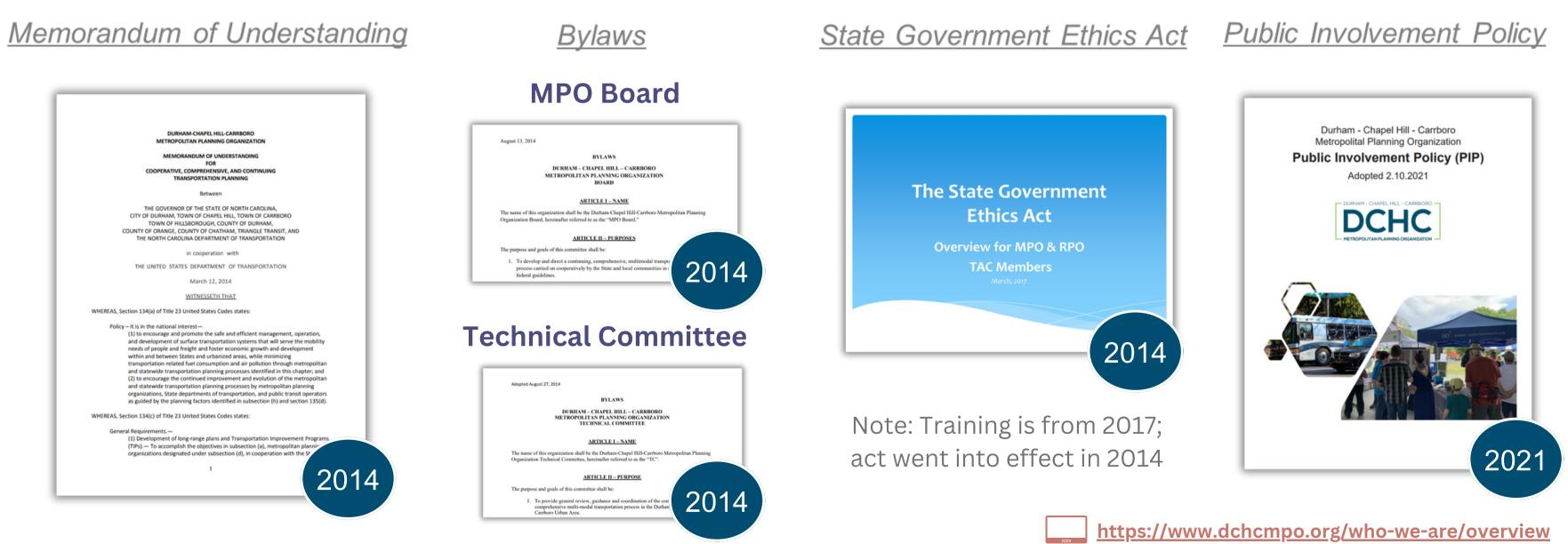
DCHCMPO.ORG



https://www.dchcmpo.org/who-we-are/members

Governing Documents

These documents lay out the requirements of the MPO, the purpose of the board and technical • committee, the requirement to make ethical decisions, and the methods by which the MPO will involve the public in making these decisions



DCHCMPO.ORG



MPO Governance Roles

Board

- Participation attend monthly, ad hoc committee, and project meetings; communicate with the public and collect information from your local community; annual ethics filings
- **Oversight** approve, advocate MPO priorities, provide guidance

Technical Committee

- Participation attend monthly, ad hoc committee, and project meetings; distribute, coordinate, and collect information within member organizations; distribute and collect information within local community; provide regular project updates
- **Oversight** guidance and input; advance local transportation projects

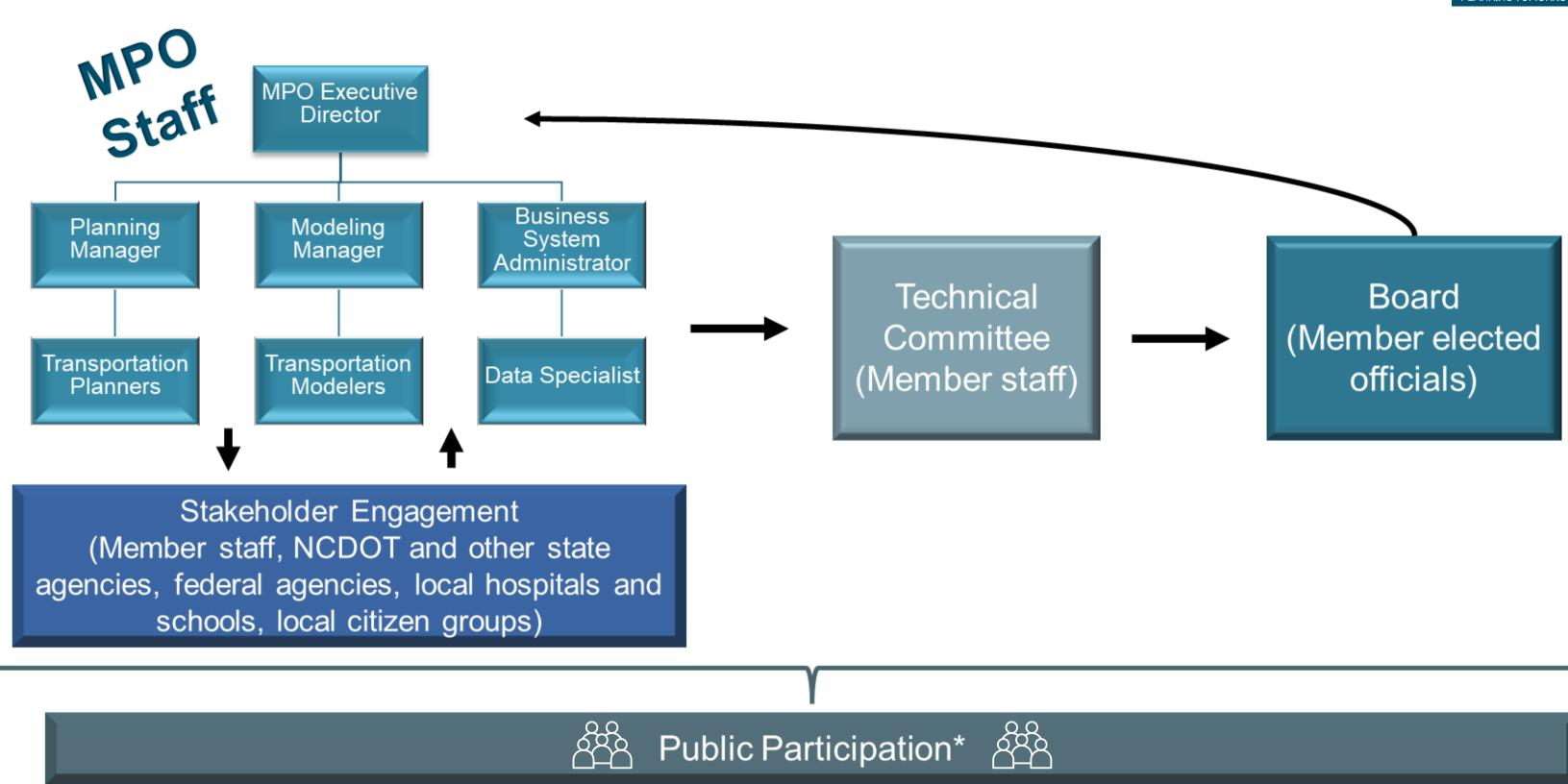
MPO Staff

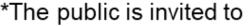
- Carries out directives from the Board
- Plans, models, financial management





What does this process look like?







*The public is invited to take part at every stage of the transportation process

Who are the DCHC MPO Staff?



Andy Henry Principal Planner



Casey Chae Business Systems Administrator



Colleen McGue MPO Planning Manager



David Miller MPO Transportation Planner



Filmon Fishastion MPO Transportation Planner



Jean Debnam Administration Support



Kelly Richard MPO Transportation Planner



Madeline Galliano MPO Transportation Planner








Dolly Hall-Quinlan MPO Transportation Modeler



Doug Plachcinski MPO Executive Director



Yanping Zhang MPO Modeling Manager



IMNI

Monet Moore MPO Principal Planner

https://www.centralpinesnc.gov/our-staff

Partnering with NCDOT

Many levels/offices

- Transportation Planning Division (TPD) i.e. comprehensive plans
- Integrated Mobility Division (IMD) i.e. transit projects
- Local Highway Divisions (5, 7, 8) local project support
- Strategic Prioritization of Transportation (SPOT) i.e. run technical prioritization process
- State Transportation Improvement Program (STIP) i.e. manage statewide programming
- Feasibility Studies i.e. express designs

Other NCDOT key elements

- Maintain 80,000+ miles of public roads (2nd most in country behind Texas)
- Distribute federal funds to MPO for transportation planning activities



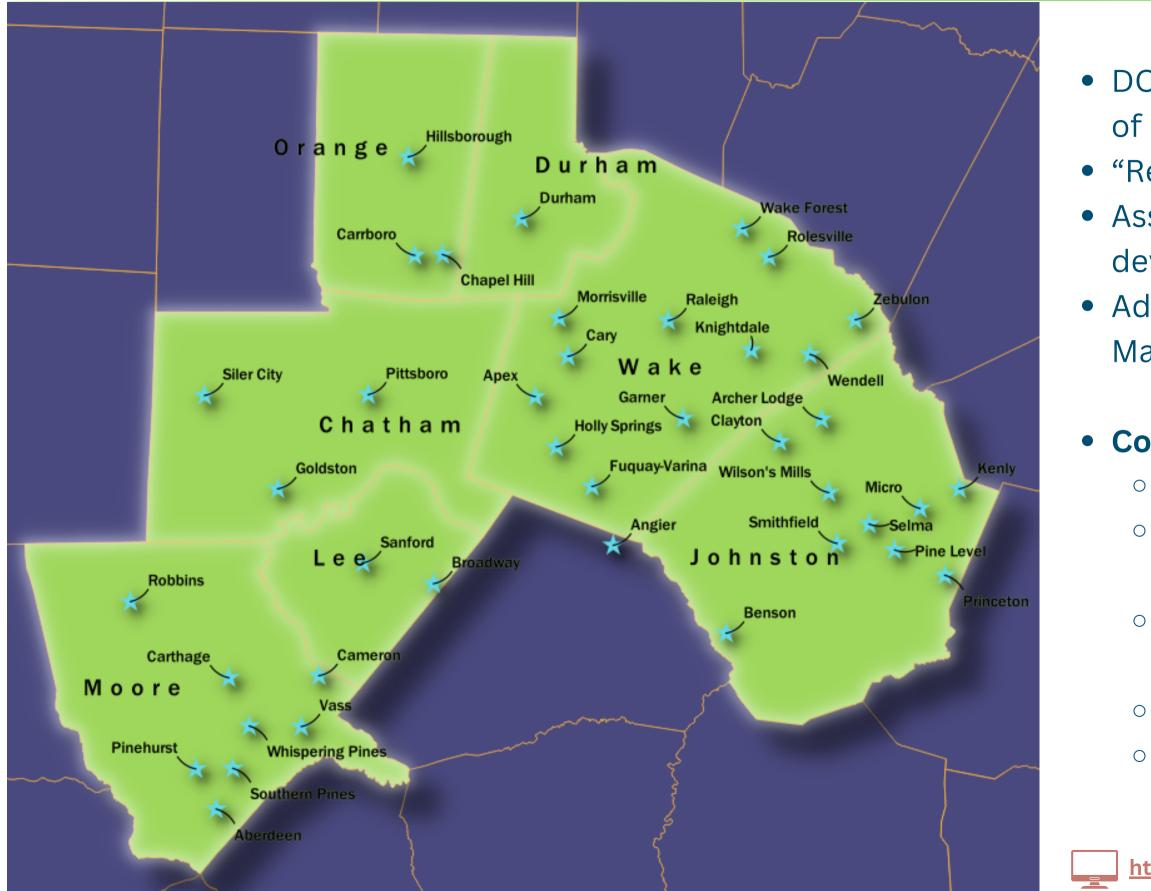




Integrated Mobility Division N.C. DEPARTMENT OF TRANSPORTATION



Central Pines Regional Council (CPRC)



DCHCMPO.ORG



- DCHC MPO officially moved from City of Durham to CPRC in July 2023
- "Regional" Coordination
- Assists with long-range plan (MTP)
 - development
- Administers Transportation Demand Management (TDM) Program

• Coordinates other regional issues:

- Aging and Human Services
- Community and Economic
 - Development
- Environment and Resilience
 - Water Quality
- Housing
- Mobility and Transportation
 - Land Use

https://www.centralpinesnc.gov/areas-focus

Federal Transportation

Federal Transit Administration (FTA)

- Public transportation ("transit") includes buses, subways, light rail, commuter rail, monorail, passenger ferry boats, trolleys, inclined railways, demand response, and people movers
- Provides financial assistance to develop new transit systems and improve, maintain, and operate existing systems
 (Section 5303, 5307, 5310, 5339, and 5340 funds)
- Oversees grants to state and local transit providers

Federal Highway Administration (FHWA)

- Funds are allocated to, and administered by
 - NCDOT's Transportation Planning Division (TPD)
 - and used to support transportation planning
 - activities
- Conducts quadrennial certification review process for all MPOs
- Provides technical assistance and project review assistance





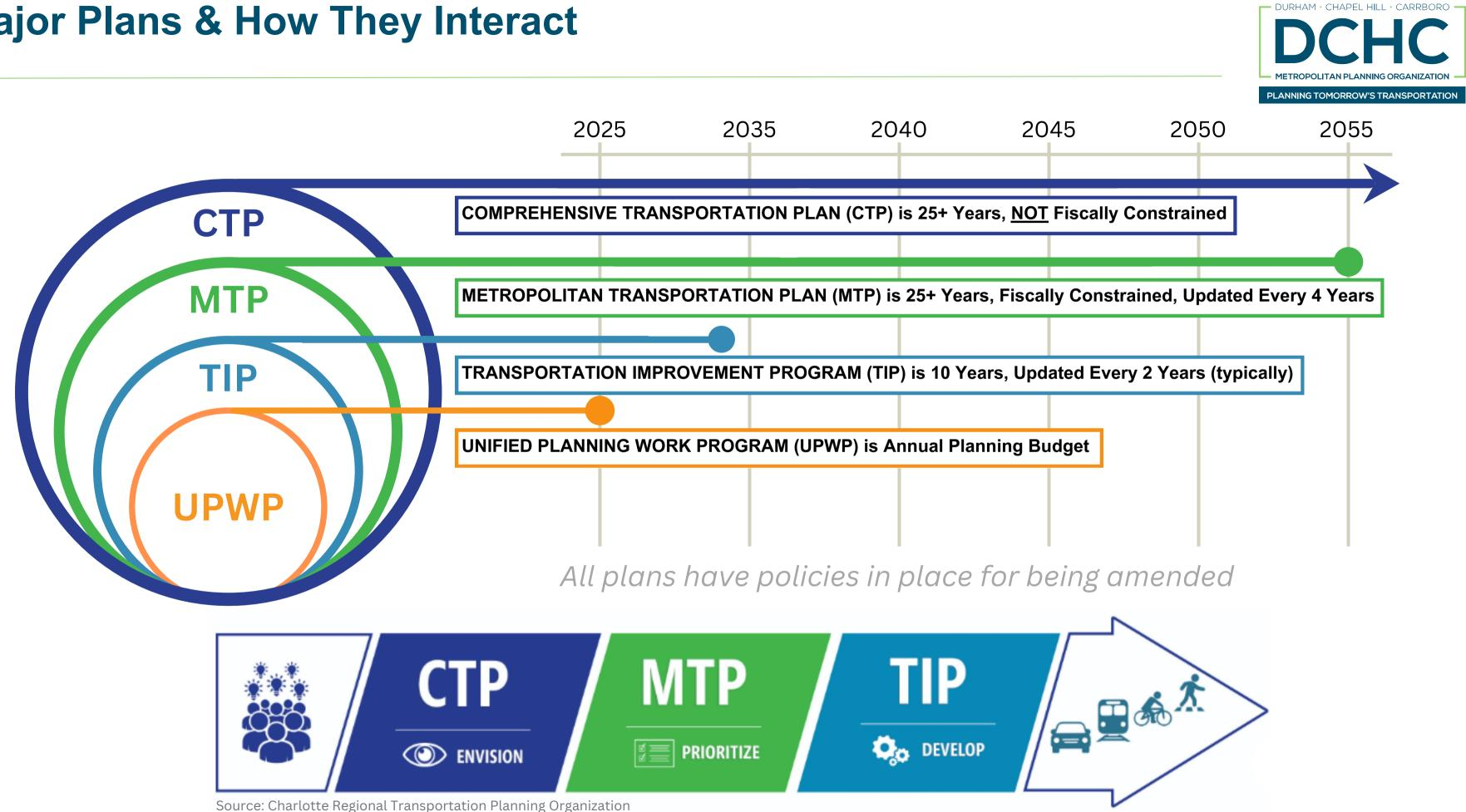


DCHC MPO Major Planning Documents





Major Plans & How They Interact



DCHCMPO.ORG

Comprehensive Transportation Plan (CTP)




Adopted: 2017 *Currently Updating*



Required by State (25+ Years; All Projects)



NOT Fiscally Constrained

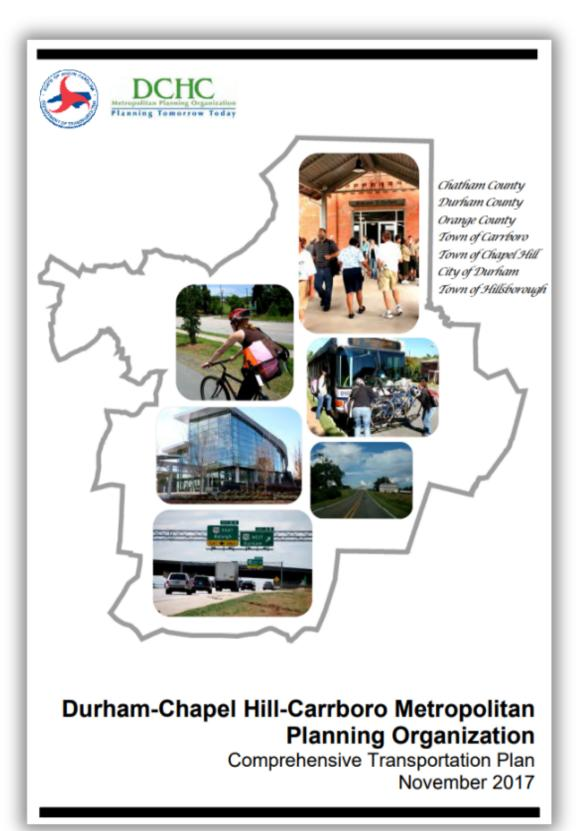


NO Update Requirement

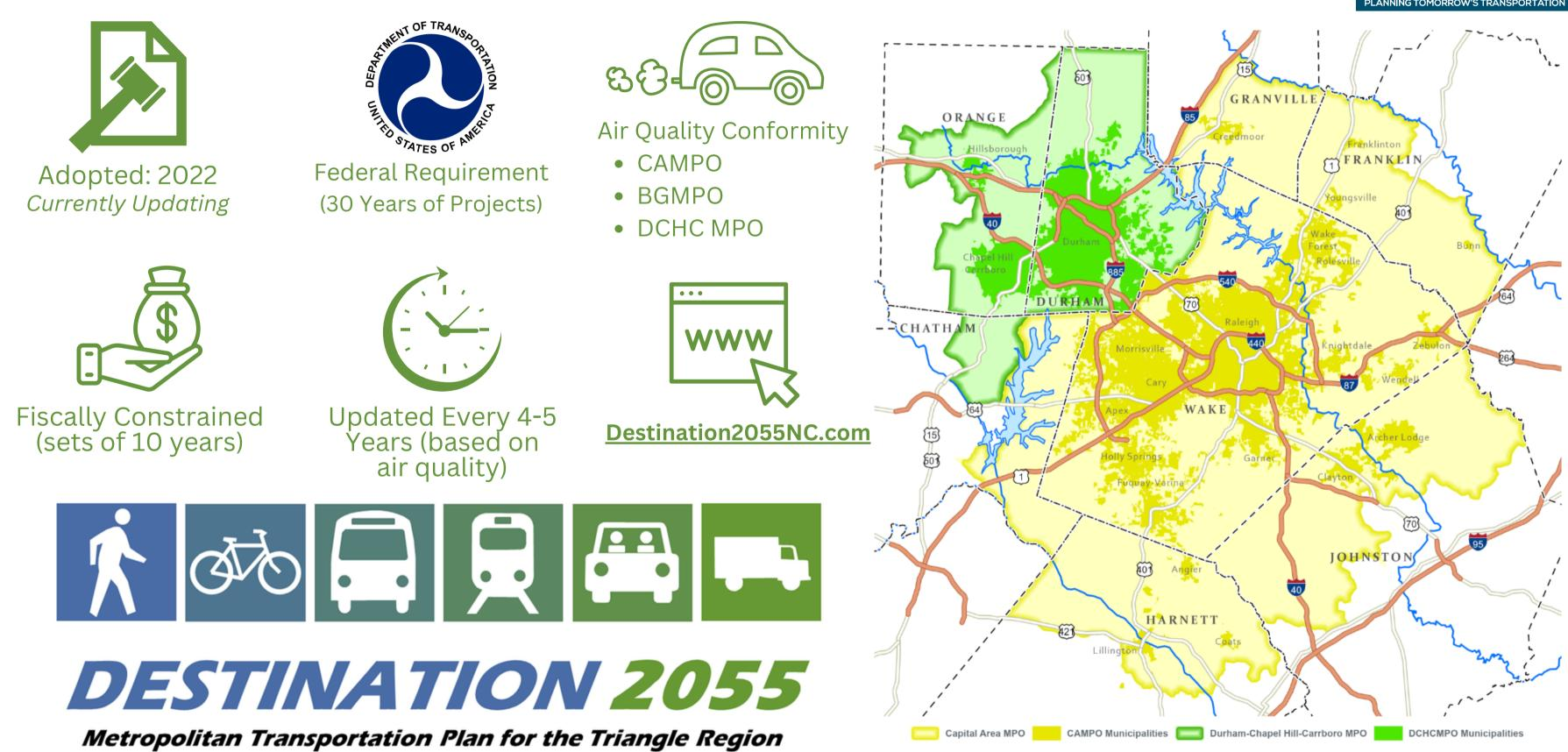


https://www.dchcmpo.org/what-we-do/programs-plans/comprehensive-transportation-plan





Metropolitan Transportation Plan (MTP)





Transportation Improvement Program (TIP)



Adopted: 2024 Continuously Amended



Required Federally and Must Match State Plan (10 Years of Projects)



Where Projects Get Funded



Updated Every 2 Years (Typically)

https://www.dchcmpo.org/what-we-do/programs-plans/transportation-improvement-program

DCHCMPO.ORG



Transportation Improvement Program



FY2024-2033



Unified Planning Work Program (UPWP): Budget


- Determines funding amount and distribution of:
 - Surface Block Grant (BGDA) staffing and special studies
 - Local shares/ member dues
 - Formula Grants (5307, 5309, 5339) split letters; specific to transit
 - Transit planning funds (i.e. 5303)



- Competitive FTA Grants (5310 enhanced mobility)
- Triennial Review of FTA Grantees
- 4-Year MPO Certification Review
- Annual Self-Certification (outlines how we conform to federal planning guidelines and requirements)

https://www.dchcmpo.org/what-we-do/programs-plans/unified-planning-work-program





Updated

Annually

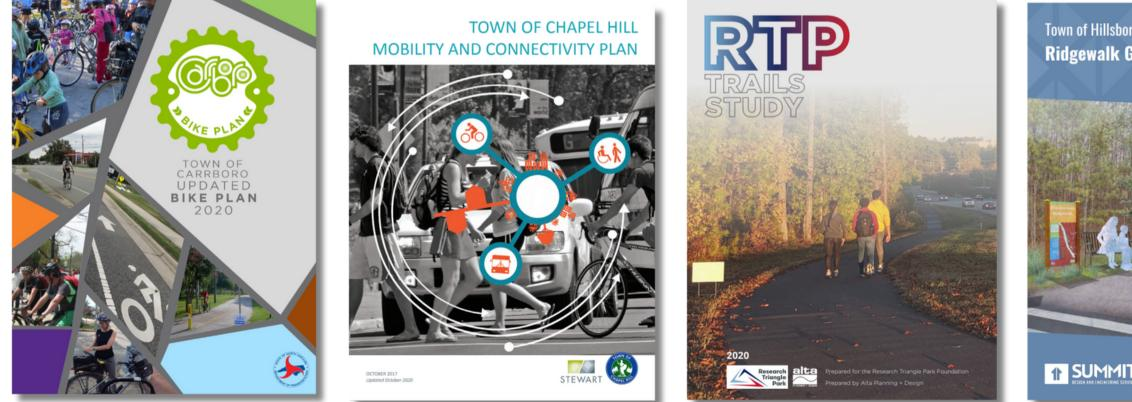
Other Planning & Policy Work






Bicycle and Pedestrian Planning

- Projects should be in local plans and vetted
- Projects should be prioritized by members prior to submission to MPO for funding
- Regional efforts such as the Triangle Bikeway Study (more coming soon)



https://www.dchcmpo.org/what-we-do/programs-plans/bicycle-pedestrian-programs





DCHCMPO.ORG



Town of Hillsborough, North Carolina **Ridgewalk Greenway Feasibility Study** lune 2023

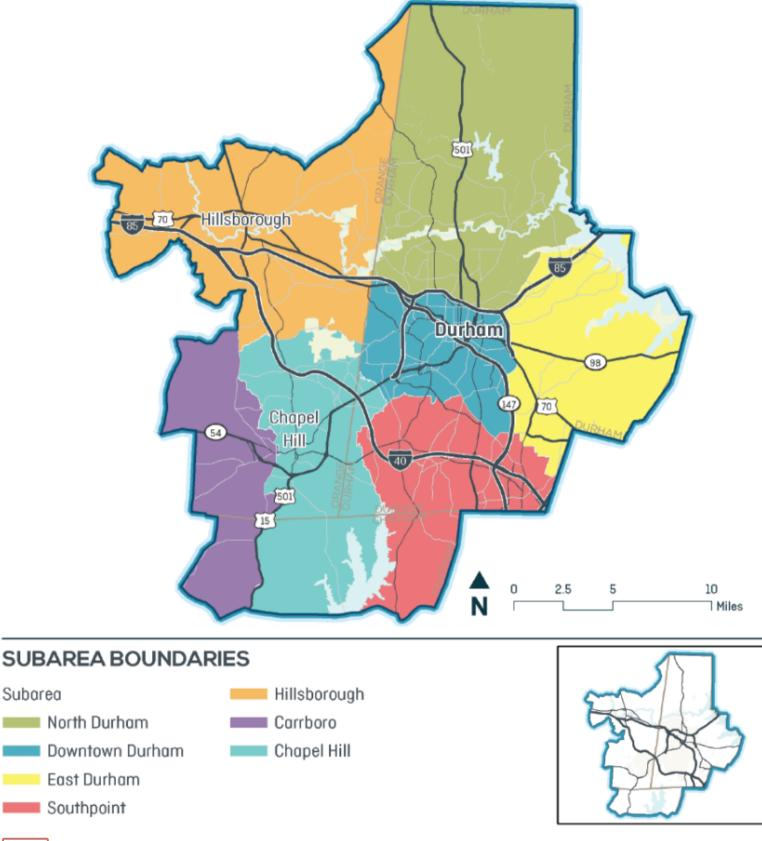


David Miller MPO Transportation Planner

david.miller@dchcmpo.org 919-503-4118



Congestion Management Process (CMP)



- Required by federal law
- Relieve congestion and maximize safety/mobility of people/goods
- Recent survey looked at prioritizing types of projects
- Congestion Reduction Training Available

Develop performance measures

https://www.dchcmpo.org/what-we-do/programs-plans/congestion-management-process

DCHCMPO.ORG





Yanping Zhang **MPO Modeling Manager** yanping.zhang@dchcmpo.org 919-503-4125



Transportation Demand Management (TDM)

- Funded by DCHC MPO and CAMPO
- Program that encourages individuals to use existing transportation infrastructure more efficiently by using alternative transportation methods, including:
 - Transit
 - Walking
 - Biking
 - Carpool & Vanpool
 - Telework & Flexible Schedules
- Program participants include:
 - City of Durham, GoTriangle, Chapel Hill, Carrboro, NCSU, UNC, NCCU, Duke University



https://www.centralpinesnc.gov/mobility-transportation/triangle-transportation-choices













Go Chapel Hill .org Alternative Commute Options



Shuchi Gupta Principal Planner sgupta@centralpinesnc.gov 919-558-2715

TRIANGLE TRANSPORTATION CHOICES

Title VI and Environmental Justice

- Americans with Disabilities Act (ADA) Transition Plan no update requirement
- Title VI updated as needed, annual assurances in UPWP
 - Internal Title VI training
- Environmental Justice Report actively being updated
- Limited English Proficiency Plan updated every 3 years = 2024
 - Documents should be in English and Spanish



https://www.dchcmpo.org/work-with-us/non-discrimination-policy-title-vi

DCHCMPO.ORG











Kelly Richard MPO Transportation Planner kelly.richard@dchcmpo.org 919-503-4119



County Transit Plans and Mobility Management

- The Greater Triangle Region has three (3) transit plans
- Plans use transit tax funds
- Long-term, but implemented through 4year plans (short-range) and 1-year programs
- MPO Roles
 - Leading Bus Speed and Reliability Study (Durham)
 - Oversight of alternate fund sources and plans, such as the Coordinated Plan
 - Oversee flexible funding requests

<u>https://www.dchcmpo.org/what-we-do/programs-plans/transit-plans/county-transit-plans</u>















Existing Regional Transit

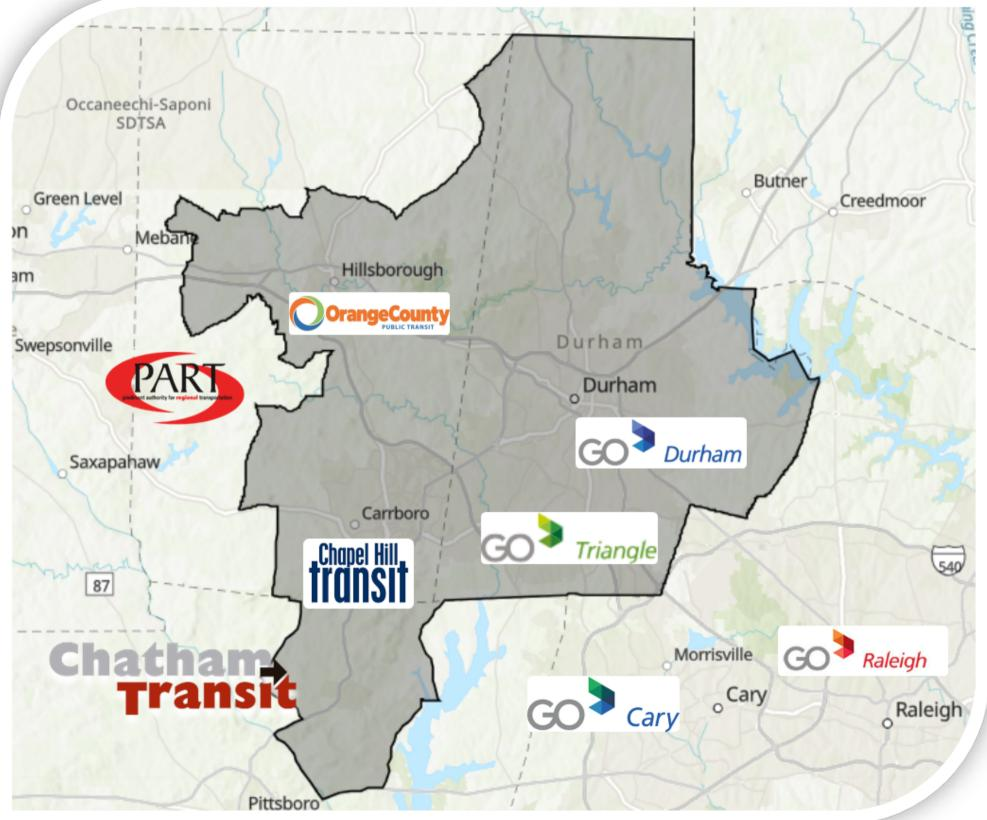
Public Transportation Providers in our Region

- Chatham Transit
- Chapel Hill Transit
- GoDurham
- GoTriangle regional transit authority
- Orange County Public Transportation

Providers We Coordinate With

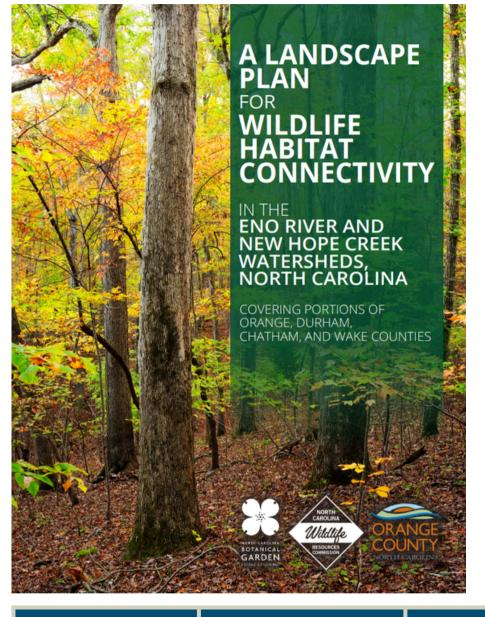
- Piedmont Authority Regional Transportation
 (PART) exists on the boundary edge; Alamance

 Burlington Express (commuter bus)
- GoCary Cary residents are eligible for rides to Durham and Orange counties
- GoRaleigh





Wildlife Corridor Management - COMING SOON!



- French Broad River MPO also has a plan
- FHWA Wildlife Crossings
 Grant Program

Types

Crossings

Overpasses or underpasses that

help animals move across

barriers such as freeways.

State	Annual Average # of Animal- Vehicle Crashes	Societal Cost Using State's Crash Costs	Societal Costs Using FHWA Crash Costs
North Carolina	21,658	\$424,460,520	\$509,066,100

https://www.dchcmpo.org/what-we-do/programs-plans/special-studies

https://highways.dot.gov/sites/fhwa.dot.gov/files/public-roads-magazine-winter-2023-edition.pdf

DCHCMPO.ORG





A manual for transportation agencies and their partners to include wildlife concerns in their transportation planning process.

Types of Wildlife Corridors




Connective Habitat

Uninterrupted areas of natural land that connect two or more large habitat hubs.

Stepping Stone

A series of unconnected habitat areas that provide shelter or food between larger habitat hubs.

Other Special Studies and Plans







US 70 West

Safe Streets and Roads for All (SS4A) Vision Zero Action Plan



Update



https://www.dchcmpo.org/what-we-do/programs-plans/special-studies

DCHCMPO.ORG



Triangle Regional Model (TRM)

- The TRM is a mathematical computer model used by transportation planning agencies in the region to develop and evaluate strategies that support mobility, access, economic health, and quality of life.
- Area covered by the TRM:
 - 3,533 square miles
 - 40 jurisdictions
 - 2,965 analysis zones
- The Triangle Regional Model Generation 2
 (TRMG2) is a new travel forecasting tool that
 supports regional transportation planning
- CommunityViz process is input from local jurisdictions that are critical to this model

https://itre.ncsu.edu/focus/modeling-and-computation/trm/



Website and Things to Know

Planning Resources (transit & streets)



Project Updates (new and existing)



Amendment Request Details

Request Type*	New Project
Status	Initial Submission
Request Date	04/09/2024

Agendas - https://dchcmpo.legistar.com/Calendar.aspx

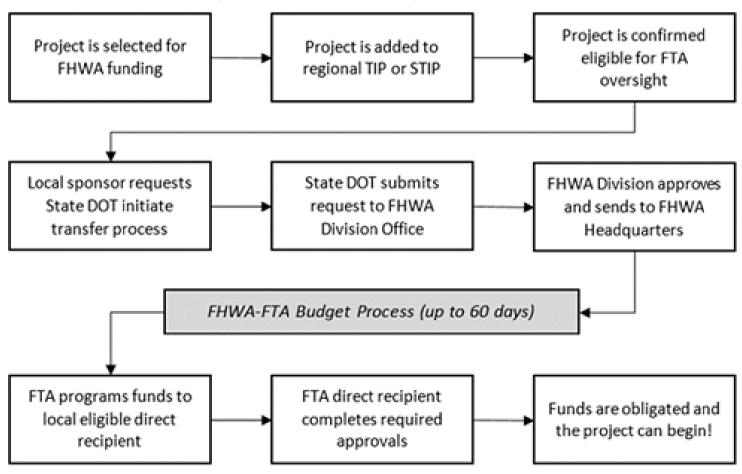
Agenda Item Requests (including letters of support)

DURHAM • CHAPEL HILL • CARRBORO METROPOLITAN PLANNING ORGANIZATION

4307 Emperor Boulevard • Durham, NC 27703 • Phone (919) 503-4123 • dchcmpo.org

Agenda Item Request Forms must be submitted to DCHC MPO by Tuesday at 5 p.m. - two weeks before the meeting date. The supporting attachments may be submitted to DCHC MPO by Tuesday at 5 p.m. - one week before the meeting date. Meeting dates can be found <u>here</u>. A listing of DCHC MPO staff can be found <u>here</u>.

"Flex" Funding (transit projects)



DCHCMPO.ORG



AGENDA ITEM REQUEST FORM

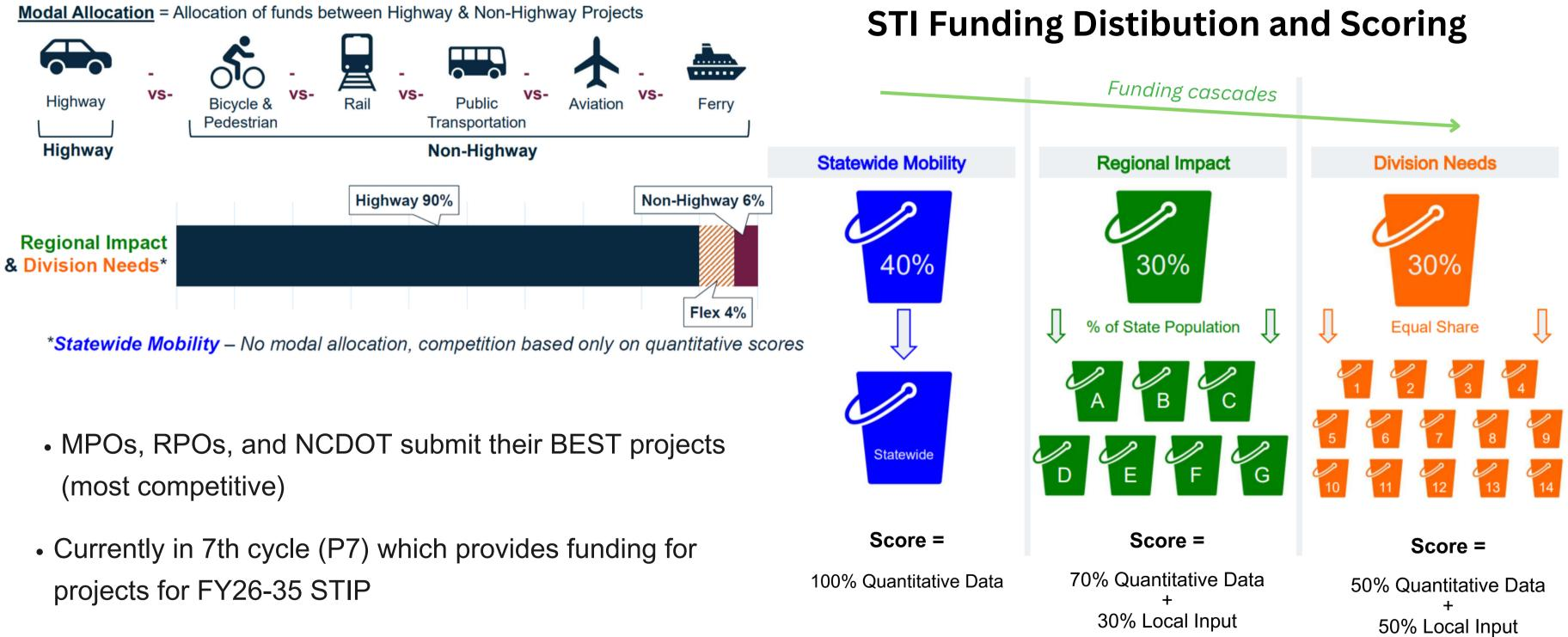


How Do Construction Projects Get Funded?





Strategic Transportation Investments (STI) Law - State Priorities





https://connect.ncdot.gov/projects/planning/Pages/PrioritizationResources.aspx

DCHCMPO.ORG





Locally Administered Projects - Local Prioritization (competitive)

- Strategy for funding local projects that are less likely to receive SPOT funding
- Projects scored based on MPO federal funding policy
- Requires at least 20% local match (general rule of thumb for federal funds is 80% federal/20% local)
- New projects are scored differently from existing projects
- Revisions to policy coming soon

<u> https://www.dchcmpo.org/resources/locally-managed-project-training</u>

DCHCMPO.ORG





Competitive Scoring Criteria

10	Connectivity
10	Access to Transit
10	Population and Employment Density
30	Project Phase
10	Local Priority
15	Environmental Justice and Equity
15	Safety
15	Emission/VMT Reduction
115	TOTAL POSSIBLE SCORE

How Do I Share What I Have Learned?





Spread the Word (and some additional perspectives)



Find this presentation on our website

https://www.dchcmpo.org/who-we-are/overview



Learn more about Central Pines and stay tuned for an updated guide coming soon

The Transportation Planning Process Briefing Book

Key Issues for Transportation Decisionmakers, Officials, and Staff

2)

Transportation Planning Capacity Building

A Publication of the Transportation Planning Capacity Building Program

2 U.S. Dec Federal Highway Administration

TP

ent of Transportatio


CENTRAL PINES REGIONAL COUNCIL

> 2023-2024 **Elected Official**



DCHCMPO.ORG

DURHAM · CHAPEL HILL · CARRBORO PLANNING TOMORROW'S TRANSPORTATION



Watch a video or read the 12-page document



Thank You!



DCHCMPO.ORG



Kelly Richard) Kelly.Richard@dchcmpo.org 919-503-4119